Bangladesh Natural Disaster Profile

GDP (PPP): \$258.8 billion

Population Below Poverty Line: 35.6%

GDP Per Capita: \$1,900

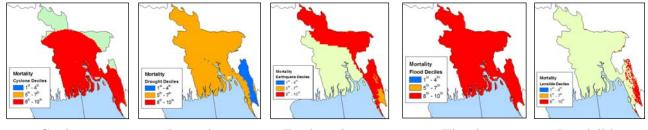
Basic Facts:

Area: 144,000 km² Coastline: 580 km Population: 141,340,476

Natural Disaster Risk Hotspots:

Image: CyclonesDroughtsEarthquakesFloodsLandslides

Natural Disaster Risk Hotspots (Weighted by Mortality)



Cyclones

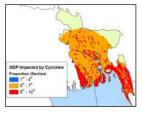
- Droughts
- Earthquakes
- Floods

Landslides

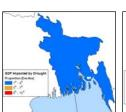
EM-DAT Information (1907-2004):

Disaster	# of Events	Total Killed	Avg. # Killed	Total Affected	Avg. # Affected
Cyclone	137	614,112	4,483	63,817,281	465,820
Drought	5	18	4	25,002,000	5,000,400
Earthquake	6	34	6	19,125	3,188
Flood	64	50,310	786	369,678,156	5,776,221
Volcano	-	-	-	-	-

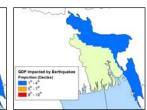
Natural Disaster Risk Hotspots (Weighted by Proportion of GDP Impacted)



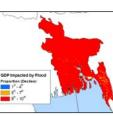
Cyclones



Droughts







Floods

CDP Impacted by Landslove



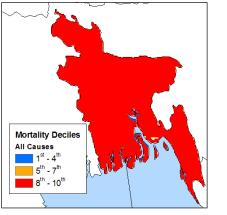
Landslides

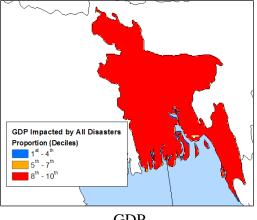


Demographic Information:

Population within 1km of coast	Population within 2 km of coast	Infant Mortality Rate
5,827,219	10,331,836	64.32

Multi-Hazard Disaster Risk Hotspots (All Hazards combined and weighted by Mortality and **Proportion of GDP Impacted**)

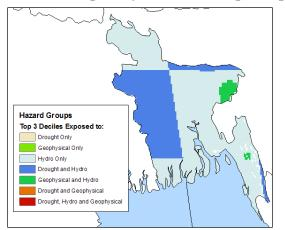




Mortality

GDP

Multi-Hazard Disaster Risk Hotspots by Hazard Groups (Top Three Deciles)



Observations

The hotspots maps indicate that cyclones and floods pose the greatest risk to Bangladesh on a country level. Sub nationally, the northern and eastern regions of the country are susceptible to earthquakes while the southeast is particularly vulnerable to all five hazards. Lastly, the combined multi-hazard maps for mortality and GDP show that Bangladesh ranks in the top 3 deciles of risk when compared to the rest of the world.

