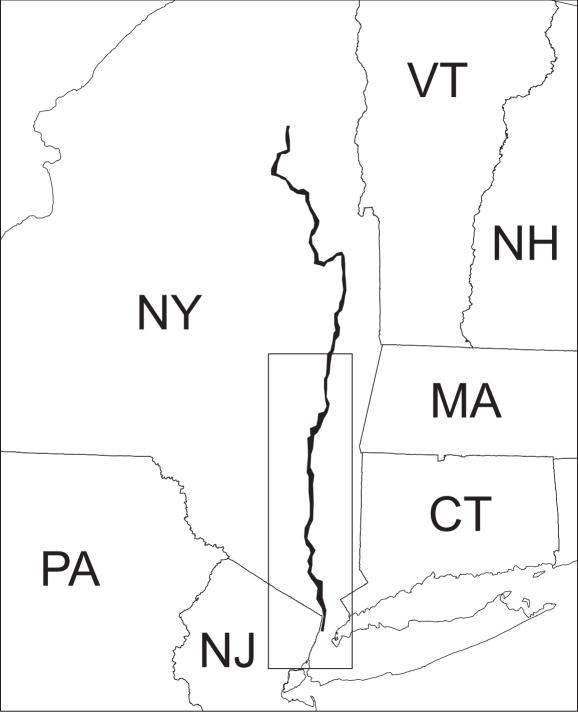


**HUDSON RIVER** 

150 Federal Dam

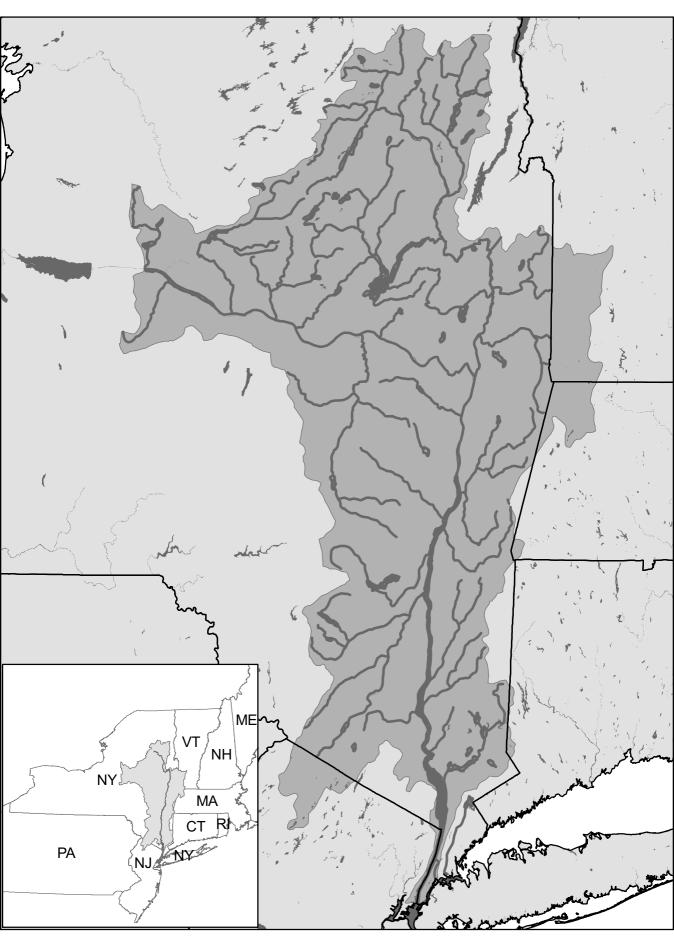
Hudson River Estuary Program/NYSDEC

Extent of the Hudson River estuary

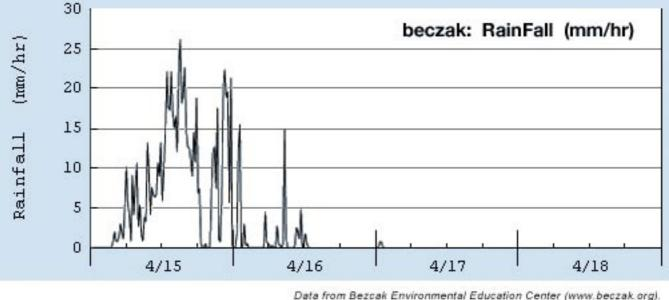


Map created by Linda Pistolesi using data publicly available from www.census.gov.

## **Hudson River Watershed**



Map created by Frank Nitche using data publicly available from the U.S.G.S. and New York State GIS Clearinghouse.



Center (www.beczak.org).

## Incomplete Salinity Graph



Data from Bezcak Environmental Education Center (www.beczak.org).

