## Snapshot Day 10/24/14 Data (Salt Front RM 65.3)

RM -2, Valentino Pier

Theresa Geelhoed and Erin Maquire, NYS SCA members Barbara Taragab, Elissa Eisenberg, Chris Doyle The Brooklyn New School PS 146 4<sup>th</sup> graders – 32 students, Adults 10

GPS Latitude N: 40°40'42. 10" - W-74°01'06.07





River Bottom: rocky near the little beach area More sketches at the end of this document.

Location: Valentino Pier, Redhook, Brooklyn, NY **Area:** A large pile of rocks with a small rocky "beach"; area with large pier;

## **Surrounding Land Use:**

Beach – 5%;

Urban/residential 5%; Industrial/Commercial 90%; - surrounding area landscaped with sea grasses. It is used as a dog walk although signs prohibit that use. Fishing was happening at end of the pier.

Sampling Site: beach Shoreline: Pier, riprap

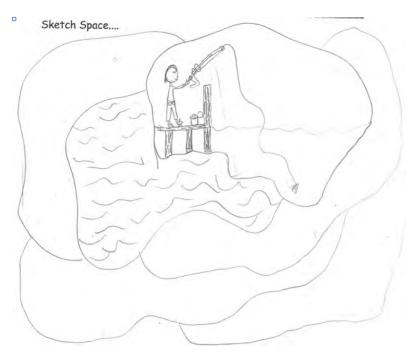
ITEM	Time	Reading 1	Reading 2	Comments		
Physical				Nearby Flags on		
Air Temperature	9:30 AM	10°C		pole became		
	10:30 AM	15°C				
Wind Speed	9:30 AM	Beaufort Force #5	Used flag for Beaufort	Beau fort Scale		
Cloud Cover	clear					
Weather today	No rain					
· · · · · · · · · · · · · · · · · · ·						
Weather recently	Cool weather. Rain on 10/21.					
Water	9:30 AM	15°C		Average 14.66°C		
Temperature		14				
		15				
	10:00 AM	15°C		15°C		
		15				
	10.20 43.6	15		0 - 0		
	10:30 AM	15°C		15°C		
		15 15				
Water calm	yes	13				
Turbidity – short	9:30 -	40 JTU		40 cm		
sight tube	10:30 AM	40				
		40				
Chemical						
DO .	9:30 to	8mg/L	15°C	78%		
ampules	10:30 AM			7		
pH –indicator	9:30 to 10:30 AM	7		7		
solution with LaMott testabs	10.30 AM					
Salinity –	9:30 to	28 ppt		27 ppt		
refractometer	10:30 AM	28ppt		- / PP*		
		25 ppt				
Fish Catch	Number	Species	Length of	Catch Totals		
14 ftseine net,	Caught		largest			
mesh size 1/4 inch						
9:05 AM	4	Atlantic	5 inch	Diversity 2		
	1	Silversides Stringd Page	2.5 in ala	Total Catch 5		
0.20 AM	54	Striped Bass Atlantic	3.5 inch 3.5 inch	Divorgity 1		
9:20 AM	)4	Atlantic	J.J IIICII	Diversity 1		

		Silversides		<b>Total Catch 54</b>			
<b>Session Totals</b>	Diversity-	<b>Total Catch - 59</b>					
	2						
Tides	HT from ch	HT from charts 8:50 AM					
Currents	9:00-	South*	*used white	*used white daisies off the south			
	10:30 AM		side of the p	oier			
Journal Entry	I wonder w	I wonder why people make so many bridges. It just means					
from student	more cars	more cars to across them. Just use boats. And why water					
	abuse? Lik	abuse? Like pollution. Pollution is bullying to water! I					
	think bully	think bullying is the reason the water sent a fight over called					
	the famous	the famous Sandy! We're so mean!"					


Pleas




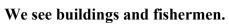




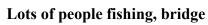
Lots of people fishing, lots of cruises, lots of liter, big waves & small waves, lost of














There's a lot of boats and the water is very choppy. I think I counted like more than 30 cars! Just wow!



Other Observations, Thoughts, Questions

I woncer why people Make so many or idges. It is means more can to go across others. That use I boats! And why water abuse? Like polyton. Polyton is bully ma to water It's like what Tanya has been telling us in health. It's unhealthy to bully waterwhe should both have equal rights! I think thullying is the reason the water self a fight over called.

Sketch Space....