
# ROCKLAND P.L.U.S PLANNING LAND USE WITH STUDENTS

Visit #2

Considering Your Community & Important Planning Elements



### Assess Both Your Local Community & The County

Score of 5 is highest



Score of 1 is lowest

### ROCKLAND P.L.U.S. PLANNING LAND USE WITH STUDENTS

COMMUNITY ASSESSMENT FORM: Team activity: to be completed in small groups in class.

Think about the village/town in which your site is located and consider its strengths and weaknesses. How can your site improve the whole community? You can use your own knowledge of the community and check the County website - https://rocklandgov.com

Rate the features of your community, scoring *Strengths* as 1 (mainly absent) to 5 (well represented). Support your number choice with a brief explanation. Once completed, brainstorm and look for ways to improve your community focusing on your lowest rankings.

Community Feature – How does your community	Community	Comments & Examples of	Rockland County	Comments & Examples of
rank in these categories?	Strengths Rank: From 1 - 5	Strengths & Challenges In Local Community	Strengths Rank: From 1 - 5	Strengths & Challenges In Rockland County
Community Character:				
Places of Historical Significance/ Arts/ Theatres				
<b>Demographic Diversity:</b> A mix of diverse people and				
cultures in the community living and working together				
Housing/Affordability/Mix of Housing: Condos/				
Apartments/ Single Family Homes/				
Options for all stages - Singles/ Families/ Retired				
Transportation/Accessibility/Walkability: Trains &				
Buses/ Complete Streets/ Sidewalks/ Safe Roads/ Bike Trails/ Safe Crosswalks/ Walking Paths connect to stores & services				
<u> </u>				
Health & Wellness: Healthy Food Choices/ Farmers Markets/ Exercise opportunities/ Preventive treatment/				
Accessible Clinics & Hospitals / Health Education available				
Social/Recreation: Opportunities across ages & prices:				
children/teens/adults/seniors				
Wilderness: Undeveloped Areas/Open Space to parkland				
Environmental Awareness, Water & Energy				
Conscious Community Awareness of Stream Protection/				
Water Conservation & Management/ Recycling/ Energy				
Conscious & Energy Savings (i.e. solar; automatic light switch				
off)/ Green Building requirements				
Education & Employment Schools available for all				
stages (pre-schools through college level; internships) and a				
range of opportunities from entry level to professional jobs.				
Safety: Street Lighting/ Fire and Police departments/				
Residents Feel Safe in their community				

## **Planning Concepts & Planning Cards**





### Integrate Wildlife Habitat with Green Space

What is it:

- Creating a wildlife habitat such as using native wetland plants to enhance an existing wetland, or creating a small pond in your dedicated green space.
- Creating connections to existing water ways, and streams, and planting native plants with winter berries for native birds
   Fast Facts:
  - Helps reverse the effects of habitat loss due to development
  - Helps reinstate native species where invasive ones have taken over
- Attracts pollinators critical to habitat Community Benefits:
  - Aesthetically pleasing
  - Bring wildlife back to the area and enjoy the ecosystem functions they provide

### **Use of the Planning Cards**

- The borders are color coded by category
- The front titles can be the same but the backs are different tools and include:
  - Definition
  - Fast facts
  - Benefit/cost savings
- Categories often cross reference to other categories with a small letter on the upper right by the photo.
- The upper left includes from 1 to 5 dollar signs, representing a relative cost for inclusion.

## Environment Enhancing Resources



### Conservation of Trees and Plants on Property

What is it

 Protecting and preserving trees and plants that are already on the property

#### Fast Facts:

 The trees and plants that are already located on the property are part of the ecosystem of that area and provide important benefits like carbon storage, shade, habitat, and slow water absorption

### Community Benefits:

- · Aesthetically pleasing
- Trees provide natural shading and can reduce the "heat-island" effect from extensive paved areas
- Trees and plants provide 'ecosystem services' such as nutrient cycling, soil preservation, and habitat for wildlife

## The cards cover a range of planning topics

### water

### energy

### transit

### Pervious Pavers



## Using the Sun



### Pervious Pavers

### What is it:

- Paving material that allows stormwater to be absorbed through its surface and put back into the ground below, rather than run-off into a storm drain system.
- Can be used to pave sidewalks, parking lots, bike paths, etc.

#### Fast Facts:

- Decreased run-off means decreased soil erosion and less sediments and pollution winding up in watersheds
- Increases infiltration of water

### Cost Savings:

- Can soak up as much as 70% to 80% of annual rainfall.
- No need to put in detention pond or other storm management solution—more property to work with.

### Rooftop Solar Panels and <sup>2</sup> Daylighting Buildings

### What is it:

- Solar panels on the roof allow the sun to be used for energy
- Daylighting buildings is the use of large, strategically placed widows to take advantage of the sun's light throughout the day

#### Fast Facts:

- Enough sunlight falls on the earth's surface every hour to meet world energy demand for an entire year.
- Daylight is beneficial to mental health Cost Savings:
  - reduce dependence on non-renewable resources for energy
  - daylighting also reduces electricity bills as it gets rid of the need for lights to be on inside during the day

### Transit Making Connections





### Transit Connections

#### What is it:

- Bus and train routes that make transit easy for people to navigate and travel within and between towns/ the county without relying on a car
- At train stations there are also bus stops and at bus stops there is bike storage, with connections to bike lanes, and walkable sidewalks

#### Fast Facts:

 Overall, public transit saves the U.S.
 4.2 billion gallons of gasoline annually (American Public Transit Association)

### Community Benefits:

- Cleaner air/ fewer emissions from the decreased individual car usage
- Easier for community members to get to school, work, doctor's appointments, etc.

## The cards 'hit the highlights' but many more benefits exist for each topic!

## Vegetated Natural Areas & Green Infrastructure also:

- Provide habitat
- Reduce polluted runoff
- Oclean & Cool the air
- O More singing birds & plants lead to less:
  - **▼**Depression/Anxiety/Stress
- Fewer emergency asthma attacks
- Reduction in crime and violence

## Rockland Country Country Club, Sparkill Green Roofs





Courtesy of Cornell Cooperative Extension Rockland County

## Nyack Memorial Park, Nyack

Porous Pavement





Courtesy of Cornell Cooperative Extension Rockland County

## Bowline Point Park, Haverstraw Rain Gardens





Courtesy of Cornell Cooperative Extension Rockland County

## Valley Cottage Library

Rain Garden, Vegetated Swales





Home for Heroes, Pearl River

Bio-Retention Area





### Tappan Zee High School

Rain Gardens, Grass Swale, Conservation Area, Porous Pavement







### Bonus: Trees for Tribs



Trees for Tribs is a NYSDEC program that improves water quality and prevents flooding. These trees are stream buffers, another form of green infrastructure.

## Children's Park in Ramapo

### **Green Infrastructure Additional Example**




Rain Barrels



Maintaining Original Trees & Shrubs

Vegetated Islands for 'run on'





**Tiny Construction** 



Student Built Tiny Construction at Irvington H.S.



Repurposing for New Uses: The Filling Station & The Market, Rte. 9, Palisades



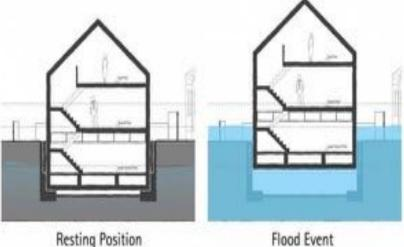
Net Zero Building, AGU Science Organization in D.C.



(L) Bus Rapid Transit Design (R) 1st Solar Electric Bus



Amphibious House near Marlow, River Thames, U.K.



Resilient waterfront design

### **Your Site Information**

- Consider your site location & orientation
- What are the community/county strengths you want to build on or link to
- What are the weaknesses you identified that you can help address
- Consider the history & if there are pieces you can amplify or preserve
- S.E.E. the space Social, Equitable, Economic and Environmental Strengths & Challenges